

Tsunami Wave Observation

South Taranaki Bight

Castlepoint: 0.12 m Wellington: 0.43 m

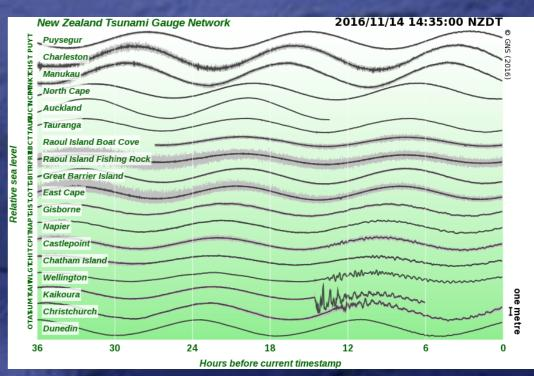
Marlborough East coast

Kaikoura Coast: 2.49m, 1.47 m

North Island

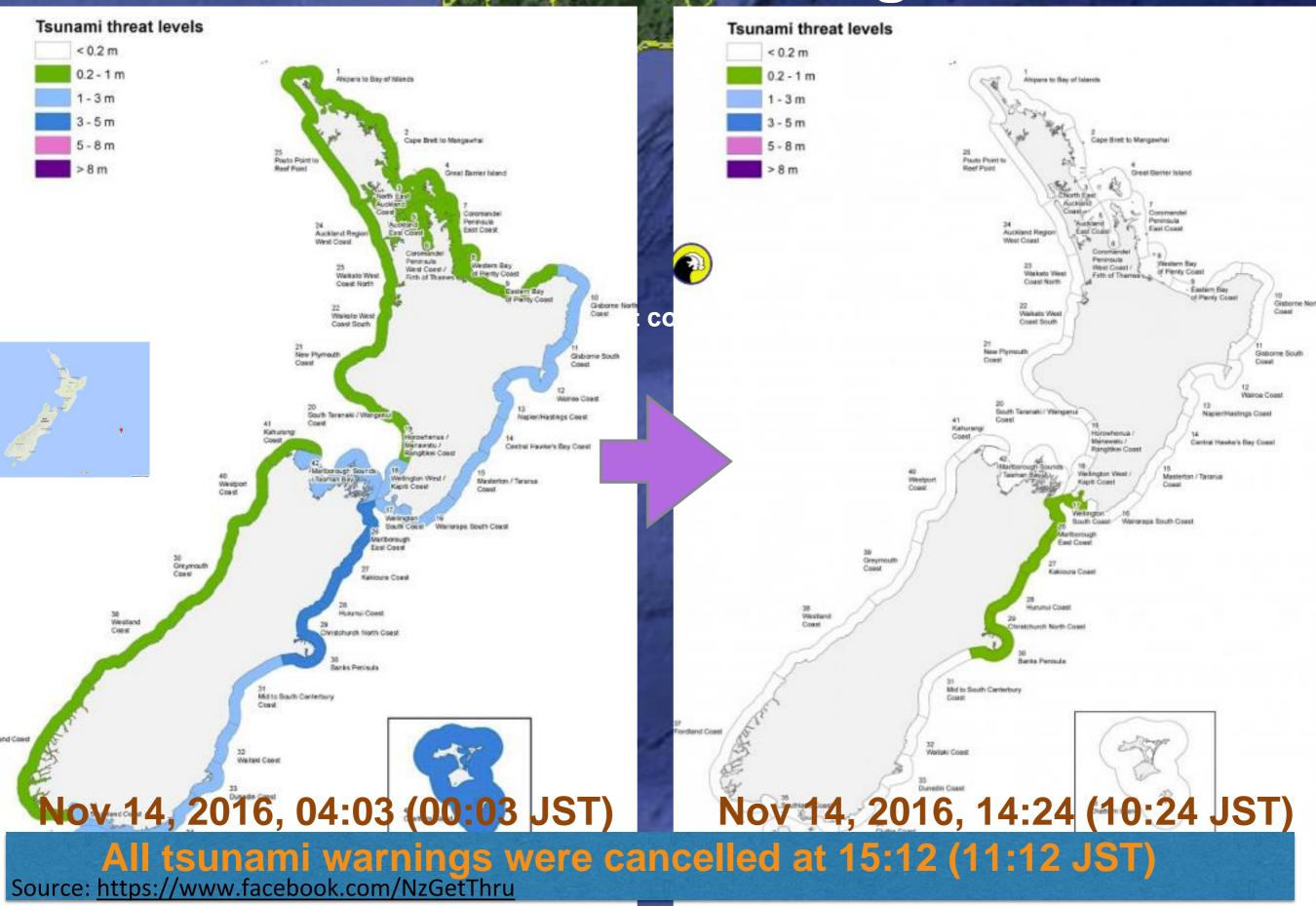
New ZealandHurunui Coast South Island Christchurch Banks Peninsula

| New Ze Puyseg | aland Tsunami ^{ur} | Gauge Network | | 2016/11/ | 14 14:35:00 | NZDI |
|------------------|--|--|--|--|---|--|
| Charles | ston | hiddhine persona i internet anno | | | | |
| Manuka | 1U | | | | | |
| North C | Cape | A PROPERTY AND A PROPERTY OF A | | | | |
| Auckla | nd | | | | | |
| Taurang | ga | | | | | |
| Raoul I | sland Boat Cove | | | | alana ku di da | |
| Raoul I | sland Fishing Rock | a di terapan da Malance den sera a sa a sera a sa a | and a state of | an a | June 19 Martin and an Administration of the | an a |
| Great B | arrier Island | and the second | | an a | | 1 |
| East Ca | pe alanna an ann an an an an an an an an an a | ana kana kana kana ana akana ayaa kana kan | ملكور ومدار الجاري الاللي إمر المراجع (1990) | ally deep almost source and also as the second second second | | |
| Gisborr | | antaine (free altra) a | and the family for a state of the second state | | | |
| Napier | | | | | | |
| Castlep | oint | | | | | |
| Chatha | m Island | | | | | |
| Welling | ton | | | | ~~~~~~~~~~~~~~~~~~~~~~~~~~~~~~~~~~~~~~~ | ~~~~~~ |
| Kaikou | ra | | | Mann | ******* | |
| Christc | hurch | | | MMM | ~~~~ | |
| Dunedi | n | | | | ~~~~~~~~~~~~~~~~~~~~~~~~~~~~~~~~~~~~~~~ | |
| | | | | | | |
| 6 | 30 | 24 | 18 | 12 | 6 | |

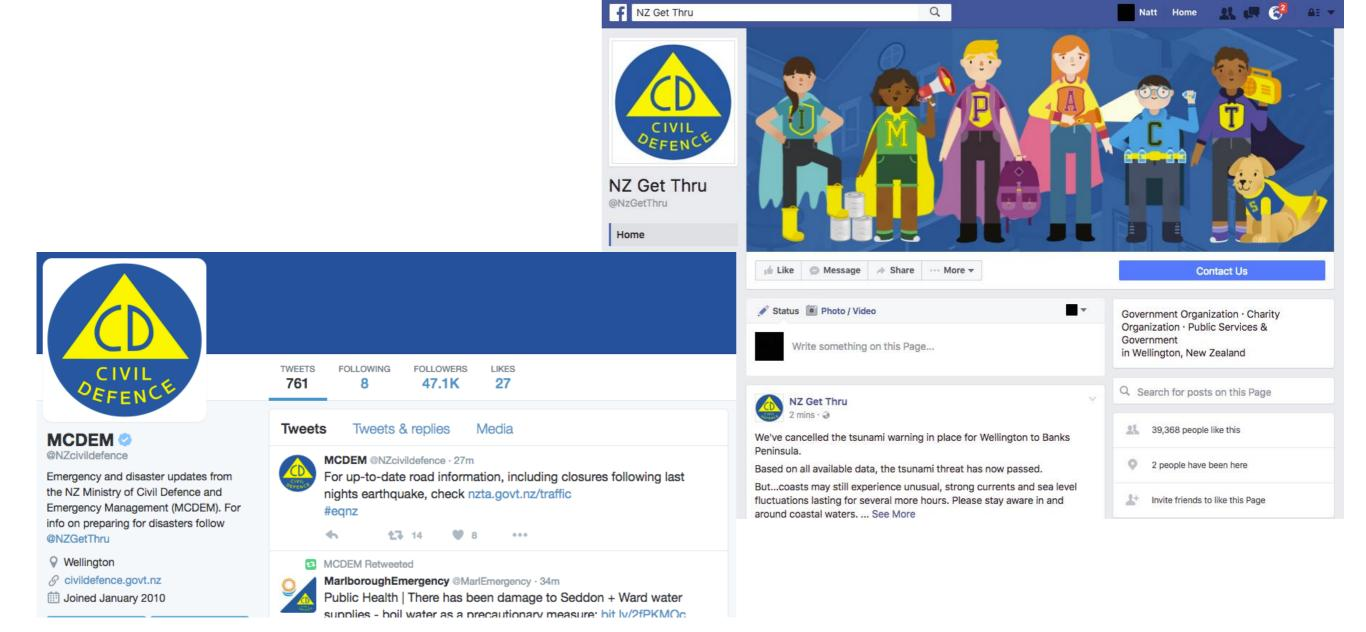


Source: <u>https://www.geonet.org.nz/tsunami</u> Source: <u>http://ptwc.weather.gov/ptwc/text.php?id=pacific.TIBPAC.2016.11.13.1304</u>

Tsunami Warnings



SNS is one of the channels for providing warning information in NZ



MCDEM: Ministry of Civil Defence and Emergency Management

Source: <u>https://twitter.com/NZcivildefence</u> Source: <u>https://www.facebook.com/NzGetThru/</u>